

GETTING TO GALVESTON




Nestled in the sparkling waters of the Gulf of Mexico, Galveston Island is more accessible than ever. Having the flight volumes of the nation's fourth-largest city provides maximum flexibility for scheduling. Just south of Houston, an oasis waits to meet your needs.

Directions from Airport: CLICK HERE
Airport & Flight Information: CLICK HERE

Traffic & Construction Information: CLICK HERE

AIRPORT TRANSPORTATION




It's island time! Leave the stiff and boring behind for the excitement of Galveston Island's beachfront facilities in one of Texas' top destinations. Sit back and enjoy the ride to and stay focused on the details that matter most.

Galveston Express: <u>CLICK HERE</u>
Galveston Limousine: <u>CLICK HERE</u>
Galveston Shuttle Bus: <u>CLICK HERE</u>

Island Breeze: CLICK HERE

Lyft: <u>CLICK HERE</u> Uber: <u>CLICK HERE</u>

GETTING AROUND GALVESTON




Galveston Island Ferry: <u>CLICK HERE</u>
Galveson Island Trolley: <u>CLICK HERE</u>
Galveston Limousine: <u>CLICK HERE</u>

Island Breeze: <u>CLICK HERE</u>
Island Carriages: <u>CLICK HERE</u>
Island Transit: <u>CLICK HERE</u>

Lyft: <u>CLICK HERE</u> Uber: <u>CLICK HERE</u>

GALVESTON INFORMATION



This 32-mile-long island offers replenished beaches and a variety of worldclass attractions to make your next meeting far from ordinary.

Calendar of Events: <u>CLICK HERE</u>

Destination Services: <u>CLICK HERE</u>

Event Planning: <u>CLICK HERE</u>

Galveston Bucket List: CLICK HERE

Galveston Island Visitor Information Center: CLICK HERE

Travel Tips: <u>CLICK HERE</u>
Trip Planning: <u>CLICK HERE</u>